ITpipes 4921 Alexander Blvd Albuquerque, NM 505-341-0109

Defect Listing

Pipe Segment Refere		С	ity	Street	Mat	erial	Location C	Sewer Use	
D19-9_	_D19-8	Oliver	Springs	Sleepy Hollow	Other		Yard	Sanitary	
Upstream MH		Total Length		Year Laid	Shape		Location	n Details	
D1:	9-9	17	4.7		Circ	Circular			
DS Ma	anhole	Length s	surveyed	Year Renewed	Height	Width	Width Pipe Joint		
D1:	9-8	17	4.7		8	8	N/A		
SPR	N/A	MPR	2	PO Number			Customer		
				4397-03 Work Order		GRW			
SPRI	N/A	MPRI	2			Purpose			
QSR	N/A	QMR	2100	4397-02	Pre-Rehab		Rehabilitation S	habilitation Survey	
OF	PR .	Surve	yed By	Direction	Date		Media label		
2	2	Barry_Rogers		Downstream	20150630				
OF	PRI	Certificate Number		Pre-Cleaning	Time		Weather		
2 U-1012-164		2-16405	Jetting 07		07:46				
Date Cleaned					End Time Add		Additio	nal Info	
		2015	0630	08:01					

Distance	Condition	Cont. Dfct.	Values			la:mt	Clock Position		One de
Distance	Condition		1st	2nd	%	Joint	At/From	То	Grade
0.0 ft.	Access Point Manhole				0				
Remarks:	D19-9								
0.0 ft.	Water Level				5				
40.7 ft.	Water Level Sag				10				2
74.4 ft.	Tap Factory Made		6		0		9		
127.1 ft.	Tap Break-In		6		0		9		
172.2 ft.	Water Level				5				
174.7 ft.	Access Point Manhole				0				
Remarks:	D19-8								



ITpipes 4921 Alexander Blvd Albuquerque, NM 505-341-0109



Image Report 4/Page


Pipe Segment Refere	City	Street	Material		Location C	Sewer Use
D19-9_D19-8	Oliver Springs	Sleepy Hollow	Other		Yard	Sanitary
Upstream MH	Total Length	Year Laid	Shape		Location Details	
D19-9	174.7		Circ	cular		
DS Manhole	Length surveyed	Year Renewed	Height	Width	Pipe Joint	
D19-8	174.7		8	8	N/A	



Distance: 0.0 ft. Grade:

Condition: Access Point Manhole

Remarks: D19-9



Distance: 0.0 ft. Grade: 0

Condition: Water Level


Remarks: N/A



Distance: 40.7 ft. Grade:

Condition: Water Level Sag

Remarks: N/A



Distance: 74.4 ft. Grade: 0

Condition: Tap Factory Made

Remarks: N/A





Image Report 4/Page


Pipe Segment Refere	City	Street	Material		Location C	Sewer Use
D19-9_D19-8	Oliver Springs	Sleepy Hollow	Other		Yard	Sanitary
Upstream MH	Total Length	Year Laid	Shape		Location Details	
D19-9	174.7		Circular			
DS Manhole	Length surveyed	Year Renewed	Height	Width	Pipe Joint	
D19-8	174.7		8	8	N/A	



Distance: 127.1 ft. Grade:

Condition: Tap Break-In

Remarks: N/A



Distance: 172.2 ft. Grade: (

Condition: Water Level

Remarks: N/A



Distance: 174.7 ft. **Grade**: 0 **Condition**: Access Point Manhole

Remarks: D19-8



PACP Conditions

Pipe Segm	Pipe Segment Refere		ity	Street	Mat	erial	Location C	Sewer Use	
D19-9	_D19-8	Oliver	Springs	Sleepy Hollow	Ot	her	Yard	Sanitary	
Upstr	Upstream MH		Length	Year Laid	Sh	ape	Location Details		
D.	19-9	17	4.7		Circ	Circular			
DS N	lanhole	Length s	surveyed	Year Renewed	Height	Width	Pipe Joint		
D	19-8	17	4.7		8	8 N/A			
SPR	N/A	MPR	2	PO Number			Customer		
2001				4397-03			GRW		
SPRI	N/A	MPRI	2	Work Order		Purpose			
QSR	N/A	QMR	2100	4397-02		Pre-	Pre-Rehabilitation Survey		
C	PR	Surve	yed By	Direction		Date Media labe		alabel	
	2	Barry_Rogers		Downstream	20150630				
C	OPRI		e Number	Pre-Cleaning	Time		Weather		
	2 U-1012-16405		2-16405	Jetting	Jetting 07:46		Damp		
		Date C	Cleaned		End Time		Additio	Additional Info	
		2015	0630		08	:01			

			Stru	ctural Rat	ings	0	& M Ratin	gs	Con	nbined Ra	tings
Normal Defects		Grade Rating	No. Occur.	Rating	Grade Rating	No. Occur.	Rating	Grade Rating	No. Occur.	Rating	
			1	0	0	1	0	0	1	0	0
			2	0	0	2	1	2	2	1	2
			3	0	0	3	0	0	3	0	0
			4	0	0	4	0	0	4	0	0
			5	0	0	5	0	0	5	0	0
Code I	ID Len	gth									
			Subtotals	0		Subtotals	1		Subtotals	1	
SUMMARY		Struct	ipe Rating ural Index	0 0	0	pe Rating &M Index	2 2.0	Ove	ipe Rating erall Index	2 2.0	
			Str. Qu	ick Rating	0000	O&M Qui	ick Rating	2100	Ovrl. Qu	ick Rating	2100