

ITpipes 4921 Alexander Blvd Albuquerque, NM 505-341-0109

# **Defect Listing**

Pipe Segme	ent Refere	С	ity	Street	Mat	terial	Location C	Sewer Use		
B2-4	_B2-3	Oliver	springs	Kansas Ln	Concrete F	Pipe (non	Sidewalk	Sanitary		
Upstre	am MH	Total I	_ength	Year Laid	Sh	ape	Location Details			
B	2-4				Circ	cular				
DS Ma	anhole	Length s	surveyed	Year Renewed	Height	Width	Pipe Joint 4			
B2	2-3	15	0.9		8	8				
SPR	5	MPR	10	PO Number				Customer		
ODDI	-	MDDI		4397-03	GRW					
SPRI	5	MPRI	2	Work Order	Purpose					
QSR	5100	QMR	2500	4397-02		Pre-	Rehabilitation S	ehabilitation Survey		
Ol	PR	Surve	yed By	Direction	Date		Medi	a label		
1	5	Charlie_	Gordon	Downstream	20150909					
OF	PRI	Certificat	e Number	Pre-Cleaning	Ti	Time Weather				
2	2.5 U-615-07000491		7000491	No Pre-Cleaning	07:02		Dry			
		Date C	leaned	End Time		Additional Info				
					07	:23	CAMERA CA	N NOT PASS.		

Distance	Canaditiana	Camt Diat	Values			laint	Clock Po	Clock Position	
Distance	Condition	Cont. Dfct.	1st	2nd	%	Joint	At/From	То	Grade
0.0 ft.	Access Point Manhole				0				
Remarks:	B2-4								
0.0 ft.	Water Level				5				
32.3 ft.	Tap Factory Made		6		0		9		
92.2 ft.	Water Level Sag	S01			10				2
111.9 ft.	Water Level Sag	F01			10				2
149.7 ft.	Deposits Attached Grease				10		9		2
150.9 ft.	Tap Factory Made Active		6		0		9		
150.9 ft.	Broken Pipe Void Visible				0		10		5
Remarks:	BROKEN PIPE AT LATERAL								
150.9 ft.	Survey Abandoned				0				
Remarks:	CAMERA CAN NOT PASS DEPOSITS COM	ING OUT LAT	ERAL	•					•





#### **Image Report 4/Page**

Pipe Segment Refere	City	Street	Material		Location C	Sewer Use
B2-4_B2-3	Oliver springs	Kansas Ln	Concrete Pipe (non		Sidewalk	Sanitary
Upstream MH	Total Length	Year Laid	Shape		Location Details	
B2-4			Circular			
DS Manhole	Length surveyed	Year Renewed	Height	Width	Pipe Joint	
B2-3	150.9		8	8	4	



Distance: 0.0 ft. Grade: 0

Condition: Access Point Manhole

Remarks: B2-4



Distance: 0.0 ft. Grade: 0

Condition: Water Level


Remarks: N/A



Distance: 32.3 ft. Grade: 0

Condition: Tap Factory Made

Remarks: N/A



Distance: 92.2 ft. Grade: 2

Condition: Water Level Sag


Remarks: N/A





#### **Image Report 4/Page**

Pipe Segment Refere	City	Street	Material		Location C	Sewer Use
B2-4_B2-3	Oliver springs	Kansas Ln	Concrete F	Pipe (non	Sidewalk	Sanitary
Upstream MH	Total Length	Year Laid	Shape		Location	Details
B2-4			Circular			
DS Manhole	Length surveyed	Year Renewed	Height	Width	Pipe Joint	
B2-3	150.9		8	8	4	,



Distance: 111.9 ft. Grade: 2

Condition: Water Level Sag


Remarks: N/A



Distance: 149.7 ft. Grade: 2

Condition: Deposits Attached Grease

Remarks: N/A



**Distance:** 150.9 ft. **Grade:** 0 **Condition:** Tap Factory Made Active

Remarks: N/A



 Distance:
 150.9 ft.
 Grade:
 5

 Condition:
 Broken Pipe Void Visible


 Remarks:
 BROKEN PIPE AT LATERAL

ITpipes 4921 Alexander Blvd Albuquerque, NM 505-341-0109



### Image Report 4/Page

Pipe Segment Refere	City	Street	Material		Location C	Sewer Use
B2-4_B2-3	Oliver springs	Kansas Ln	Concrete Pipe (non		Sidewalk	Sanitary
Upstream MH	Total Length	Year Laid	Shape		Location Details	
B2-4			Circular			
DS Manhole	Length surveyed	Year Renewed	Height	Width	Pipe Joint	
B2-3	150.9		8	8	4	



Distance: 150.9 ft. Grade: 0

Condition: Survey Abandoned

Remarks: CAMERA CAN NOT PASS DEPOSITS

COMING OUT LATERAL



## **PACP Conditions**

Pipe Segr	nent Refere	C	ity	Street	Mat	erial	Location C	Sewer Use	
B2-	4_B2-3	Oliver	springs	Kansas Ln	Concrete F	Pipe (non	Sidewalk Sai		
Upsti	eam MH	Total	Length	Year Laid	Sh	ape	Location Details		
E	32-4				Circ	ular			
DSI	Manhole	Length	surveyed	Year Renewed	Height	Width	Width Pipe Joint 8 4		
E	32-3	15	0.9		8	8			
SPR	5	MPR	10	PO Number			Customer		
0001				4397-03		GRW			
SPRI	5	MPRI	2	Work Order		Purpose			
QSR	5100	QMR	2500	4397-02		Pre-	Rehabilitation S	Survey	
(	OPR	Surve	yed By	Direction	Da	ate	Media	a label	
	15	Charlie	_Gordon	Downstream	2015	0909			
(	PRI	Certificat	e Number	Pre-Cleaning	Ti	Time			
	2.5	U-615-0	7000491	No Pre-Cleaning	07:02		Dry		
	Date Cleaned				End Time		Additional Info		
					07	:23	CAMERA CAI	N NOT PASS	

			Stru	ctural Rat	ings	0	& M Ratin	gs	Con	Combined Ratings		
Norm	al Def	ects	Grade Rating	No. Occur.	Rating	Grade Rating	No. Occur.	Rating	Grade Rating	No. Occur.	Rating	
			1	0	0	4	0		1	0	0	
			2	0	0	2	0	2	2	0	2	
			3	0	0	3	0	0	3	1	0	
			4	0	0	4	0	0	4	0	0	
			5	1	5	5	0	0	5	1	5	
Code MWLS	ID F01	Length 19.7	0	0	0	2	4	8	2	4	8	
			Subtotals	1		Subtotals	5		Subtotals	6		
SUMMARY		Pipe Rating Structural Index Str. Quick Rating		5 5.0 5100	Pipe Rating O&M Index O&M Quick Rating		10 2.0 2500	Overall Pipe Rating Overall Index Ovrl. Quick Rating		15 2.5 5125		