

Defect Listing

Pipe Segment Refere		City		Street	Mat	Material		Sewer Use	
	A8-16_A8-15	Oliver	Springs	Walden rd	Concrete F	Pipe (non	Light High	Sanitary	
	Upstream MH To		Length	Year Laid	Sha	ape	Location	Details	
	A8-16	28	8.3		Circ	ular			
	DS Manhole	Length surveyed		Year Renewed	Height	Width	Pipe Joint		
	A8-15	288.3			8	8	4		
SP	R 3	MPR	N/A	PO Number			Customer		
0.00		MADDI		4397-03			GRW		
SPI	RI 3	MPRI	N/A	Work Order		Purpose			
QS	R 3100	QMR	N/A	4397-02		Pre-Rehabilitation Surve		urvey	
	OPR	Surveyed By		Direction	Da	Date		a label	
	3	Barry_Rogers		Downstream	20150730				
	OPRI	Certificate Number		Pre-Cleaning	Time		Weather		
	3		2-16405	Jetting	13:48		Dry		
		Date C	leaned		End Time		Additional Info		
		2015	0730		14:03				

Distance	Condition	Comt Diet	Values			1 - 1 - 1	Clock Position		0
	Condition	Cont. Dfct.	1st	2nd	%	Joint	At/From	То	Grade
0.0 ft.	Access Point Manhole				0				
Remarks:	A8-16								•
0.0 ft.	Water Level				5				
19.8 ft.	Tap Factory Made		6		0		3		
141.8 ft.	Tap Factory Made		6		0		3		
215.9 ft.	Hole				0		2		3
217.7 ft.	Tap Factory Made		6		0		3		
285.9 ft.	Water Level				5				
288.3 ft.	Access Point Manhole				0				
Remarks:	A8-15			•	•				•





Image Report 4/Page

Pipe Segment Refere	City	Street	Material		Location C	Sewer Use
A8-16_A8-15	Oliver Springs	Walden rd	Concrete Pipe (non		Light High	Sanitary
Upstream MH	Total Length	Year Laid	Shape		Location Details	
A8-16	288.3		Circ	ular		
DS Manhole	Length surveyed	Year Renewed	Height	Width	Pipe Joint	
A8-15	288.3		8	8	4	



Distance: 0.0 ft. Grade: 0

Condition: Access Point Manhole


Remarks: A8-16



Distance: 0.0 ft. Grade: 0

Condition: Water Level

Remarks: N/A



Distance: 19.8 ft. Grade: 0

Condition: Tap Factory Made

Remarks: N/A



Distance: 141.8 ft. Grade: 0

Condition: Tap Factory Made

Remarks: N/A






Image Report 4/Page

Pipe Segment Refere	City	Street	Material		Location C	Sewer Use
A8-16_A8-15	Oliver Springs	Walden rd	Concrete Pipe (non		Light High	Sanitary
Upstream MH	Total Length	Year Laid	Shape		Location Details	
A8-16	288.3		Circ	ular		
DS Manhole	Length surveyed	Year Renewed	Height	Width	Pipe Joint	
A8-15	288.3		8	8	4	



Distance: 215.9 ft. Grade:

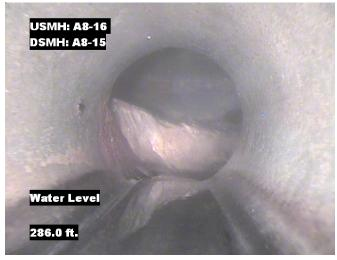
Condition: Hole Remarks: N/A



Distance: 217.7 ft. Grade: (

Condition: Tap Factory Made


Remarks: N/A



Distance: 285.9 ft. Grade: 0

Condition: Water Level

Remarks: N/A



Distance: 288.3 ft. Grade: 0

Condition: Access Point Manhole

Remarks: A8-15



PACP Conditions

Pipe Segment Refere		City		Street	Mat	erial	Location C	Sewer Use	
A8-16_A8-15		Oliver Springs		Walden rd	Concrete Pipe (non		Light High	Sanitary	
Upstre	Upstream MH Total Length		Year Laid St		Shape Loca		tion Details		
A8	-16	28	8.3		Circular				
DS M	anhole	Length s	surveyed	Year Renewed	Height	Width	Width Pipe Joint		
A8	A8-15		8.3		8	8	4		
SPR	3	MPR	N/A	PO Number			Customer		
0001	•	MDDI	NI/A	4397-03 Work Order			GRW		
SPRI	3	MPRI	N/A				Purpose		
QSR	3100	QMR	N/A	4397-02		Pre-	Pre-Rehabilitation Survey		
O	PR	Surve	yed By	Direction	Date		Media label		
;	3	Barry_Rogers		Downstream	20150730				
OF	PRI	Certificate Number		Pre-Cleaning	Time		Weather		
;	3 U-1012-16405		Jetting	13:48		Dry			
		Date C	leaned	End Time		Additional Info			
		2015	0730	14:03					

		Structural Ratings			0	& M Ratin	gs	Con	nbined Ra	tings
Normal Defects		Grade Rating	No. Occur.	Rating	Grade Rating	No. Occur.	Rating	Grade Rating	No. Occur.	Rating
		1	0	0	1	0	0	1	0	0
		2	0	0	2	0	0	2	0	0
		3	1	3	3	0	0	3	1	3
		4	0	0	4	0	0	4	0	0
		5	0	0	5	0	0	5	0	0
Continuou Code IE										
		Subtotals	1		Subtotals	0		Subtotals	1	
SUMMARY			pe Rating ural Index		Pipe Rating O&M Index		0 0		pe Rating erall Index	3 3.0
		Str. Qu	ick Rating		O&M Qui	ick Rating	0000	Ovrl. Quick Rating		3100