

## **Defect Listing**

Pipe Segment Refere		City		Street	Mat	Material		Sewer Use	
A39-2_	_A39-1	Oliver	Springs	Butler mill Rd	Concrete F	Pipe (non Light High S		Sanitary	
Upstream MH		Total Length		Year Laid	Sh	ape	Location Details		
A3	9-2	23	3.5		Circ	cular			
DS Ma	anhole	Length s	surveyed	Year Renewed	Height	Width	Pipe Joint		
A3	9-1	23	3.5		8	8	4		
SPR	N/A	MPR	1	PO Number			Customer		
				<b>4397-03</b> Work Order		GRW			
SPRI	N/A	MPRI	1			Purpose			
QSR	N/A	QMR	1100	4397-02		Pre-Rehabilitation Survey		urvey	
OF	PR .	Surve	yed By	Direction	Da	ate	Media	a label	
1	1		Gordon	Downstream	20150826				
OPRI		Certificate Number		Pre-Cleaning	Time		Weather		
1 U-615-07000491		7000491	No Pre-Cleaning 08:		08:19				
	Date Cleaned					End Time		nal Info	
					08	:32	Unable to	clean bec	

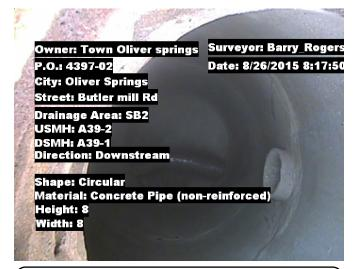
Distance	Condition	Cont. Dfct.	Values			laint	Clock Position		Crada
Distance	Condition	Cont. Dict.	1st	2nd	%	Joint	At/From	То	Grade
0.0 ft.	Access Point Manhole				0				
Remarks:	A39-2								
0.0 ft.	Water Level				5				
3.0 ft.	Tap Factory Made		6		0		12		
173.6 ft.	Roots Fine Joint				0	<b>4</b>	5		1
174.8 ft.	Tap Factory Made Capped		6		0		9		
231.8 ft.	Water Level				5				
233.5 ft.	Access Point Manhole				0				
Remarks:	A39-1								





## Image Report 4/Page

Pipe Segment Refere	City	Street	Material		Location C	Sewer Use
A39-2_A39-1	Oliver Springs	Butler mill Rd	Concrete Pipe (non		Light High	Sanitary
Upstream MH	Total Length	Year Laid	Shape		Location Details	
A39-2	233.5		Circular			
DS Manhole	Length surveyed	Year Renewed	Height	Width	Pipe Joint	
A39-1	233.5		8	8	4	



Distance: 0.0 ft. Grade: (

Condition: Access Point Manhole


Remarks: A39-2



Distance: 0.0 ft. Grade: 0

Condition: Water Level


Remarks: N/A



Distance: 3.0 ft. Grade: 0

Condition: Tap Factory Made

Remarks: N/A



Distance: 173.6 ft. Grade: 1

Condition: Roots Fine Joint

Remarks: N/A





## Image Report 4/Page

Pipe Segment Refere	City	Street	Material		Location C	Sewer Use
A39-2_A39-1	Oliver Springs	Butler mill Rd	Concrete Pipe (non		Light High	Sanitary
Upstream MH	Total Length	Year Laid	Shape		Location Details	
A39-2	233.5		Circ	ular		
DS Manhole	Length surveyed	Year Renewed	Height	Width	Pipe Joint	
A39-1	233.5		8	8	4	



**Distance**: 174.8 ft. **Grade**: 0 **Condition**: Tap Factory Made Capped

Remarks: N/A



Distance: 231.8 ft. Grade: 0

Condition: Water Level

Remarks: N/A



**Distance**: 233.5 ft. **Grade**: 0 **Condition**: Access Point Manhole

Remarks: A39-1



## **PACP Conditions**

Pipe Segment Refere		C	ity	Street	Mat	erial	Location C	Sewer Use	
A39-2	_A39-1	Oliver	Springs	Butler mill Rd	Concrete F	Pipe (non	Light High	Sanitary	
Upstre	am MH	Total	Length	Year Laid	Shape		Location Details		
A3	9-2	23	3.5		Circ	Circular			
DS Ma	anhole	Length s	surveyed	Year Renewed	Height	Width	Pipe Joint		
A3	9-1	23	3.5		8	8	8 4		
SPR	N/A	MPR	1	PO Number			Customer		
SPRI	N/A	MPRI	4	4397-03		GRW			
SPRI	N/A	IVIPRI	1	Work Order			Purpose		
QSR	N/A	QMR	1100	4397-02		Pre-	-Rehabilitation Survey		
OF	PR	Surve	yed By	Direction	D	ate	Media	dia label	
1	1		Gordon	Downstream	20150826				
OPRI		Certificate Number		Pre-Cleaning	Time		Weather		
1	1 U-615-07000491		No Pre-Cleaning	08:19		Damp			
		Date C	Cleaned	End Time		Additional Info			
					08	:32	Unable to	lean bec	

			Stru	ctural Rat	ings	0	& M Ratin	gs	Con	bined Ra	tings
Normal Defects		Grade Rating	No. Occur.	Rating	Grade Rating	No. Occur.	Rating	Grade Rating	No. Occur.	Rating	
			1	0	0	1	1	1	1	1	1
			2	0	0	2	0	0	2	0	0
			3	0	0	3	0	0	3	0	0
			4	0	0	4	0	0	4	0	0
			5	0	0	5	0	0	5	0	0
Code		efects  Length									
			Subtotals	0		Subtotals	1		Subtotals	1	
SUMMARY			pe Rating ural Index	0		pe Rating &M Index	1 1.0		pe Rating erall Index	1 1.0	
			Str. Qu	ick Rating	0000	O&M Qui	ick Rating	1100	Ovrl. Qu	ick Rating	1100