#8313

Fall Creek Regional Waste District 9378 S 650 W, P.O. Box 59, Pendleton, IN 46064 765-778-7544

Agreement for Sanitary Sewer Service

This Agreement made and entered into this day of	("Applicant") regarding the						
provision of sanitary sewer service, and the assignment of capacity in and connection to, the District's facilities for the premises located atSpringbrook Lot 351							
Street Address: 8875 Lester Pl.							
Now therefore, the parties, in consideration of the mutual promises set out in this Agreement, the receipt and sufficiency of which is hereby acknowledged, agree as follows:							
1. The Applicant agrees that all workmanship and materials shall conform to all District ordinances and the District's construction standards. District must accept and approve all work and materials before backfilling and final connection is made to the sewer mains. Any violation of this provision will cause all lines and appurtenances in violation to be removed and replaced at the Applicant's expense.							
2. The District shall have the right to enter upon the Applicant's premises at all reasonable times to inspect, repair, or replace any equipment used in connection with the District's service or which has an impact on said service.							
3. The Applicant shall be responsible for all monthly user rates, capacity charges, and tap fees. The failure to pay any rate charge or fee may result in a lien against the property and/or the termination of service to the property, the cost of which will be borne by Applicant, including,							
but not limited to, all attorney's fees and collection costs.4. The District shall not be responsible for any damages as a result of any failure to supply service unless said damages are due to default, neglect or culpability on the part of the District.							
5. If there is an available sanitary sewer within three hundred (300) feet of the property line, the property owner shall be required to connect to the District's sanitary sewer system.							
6. The Applicant and District agree that the provision of sanitary sewer service touches and concerns the property and the terms of this Agreement bind the District and Applicant and their heirs, executors, administrators, personal representatives, successors, agents, attorneys, assigns, designees, and transferees.							
The parties hereto have read and fully understand the above provisions and agree to comply with said provisions.							
FALL CRIEK REGIONAL WASTE DISTRICT APPLICANT APPLICANT							
Signature	Signature						
STATE OF INDIANA)) SS:							
COUNTY OF MADISON)							
SUBSCRIBED and sworn to before me this day of, 20							
My Commission Expires: Signature_							
Printed							
	otary Public						
Resident of County							
Inspector My Date Inspected 2/6/23 Approved Rejected Rejected							
Date Reinspected Approved Notes:	Rejected						
Size Pipe Type Pipe 5DX 3							
Basement Yes No	North						
Sump Pump Yes (No) Downspout to Ground Yes (No)	North						
Septic Tank Pumped & Filled Yes (No)							
Contractor Baldwin Exv. Special Conditions	Drawine						
Existing Home New Construction	_						
New Construction	7						
	2 Pictures						
	atachad						

STOEPPELWERTH

JOB ID SPRINGBK7.351

7965 East 106th Street, Fishers, IN 46038-2505 phone: 317.849.5935 fax: 317.849.5942

CONTROL# 105576 LEN

PARCEL# 48-15-28-403-001.351-014

> 8875 LESTER PLACE PENDLETON, IN 46064



1" = 30'

LOT AREA: 9,568 Sq. Ft. DESIGN PAD=862.75 M.F.F.E.=863.4 M.F.P.G.=863.1

LEGEND: PROPOSED GRADE PER PLAN XX.XAB AS BUILT GRADE

S.S.D.

- SUB-SURFACE DRAIN SUB-SURFACE DRAIN
SANITARY SEWER
6" AS BUILT SANITARY LATERAL
6" PROPOSED SANITARY LATERAL
STORM SEWER ASI PSL W 3/4" WATER CONNECTION WATER MAIN W SWALE

SANITARY MANHOLE

STORM MANHOLE

CURB INLET

FIRE HYDRANT STREET TREE

DRAINAGE, UTILITY & SANITARY SEWER EASEMENT DRAINAGE & UTILITY EASEMENT PLATTED MEASURED D.U.&S.S.E. D.&U.E. (P) (M)

BUILDING LINE
BUILDING LINE
MINIMUM FINISHED FLOOR
ELEVATION
MINIMUM FLOOD PROTECTION
GRADE M.F.F.E. M.F.P.G.

ME61.3 61.3 ME 67.00 59.9 60.6 25' D.&U.E 58.6 70.3 16.00 PATIO 50.00 143.05' 148.16' 147 MODEL=OXFORD C F.F.ELEV.=863.56 (SLAB)(RH) 38.37 .57 38, 46. 3 P 8.5 863.10 PSL PORCH 2.00 62.4 19.37 30' B.L. 62.9 8 D.U.&S.S.E. 31.0 46.0 D.S.=1.2% 268'± T.C.=862.35 T.C.=862.55± 62.1 62.6 67.00 5' SW 20.0 卷 ≶ **LESTER** 62.26 α 61.78 60, PLACE 5' SW

No. 80040474
STATE OF
WDIANA ORIGINALITY
STATE OF
WDIANA ORIGINALITY
SURVEY
STATE OF SURVEY
STATE OF SURVEY
SURVEY
STATE OF SURVEY
SURV

BENCHMARK TOP OF CURB=862.26

LOT 351 SPRINGBROOK SECTION 7

INST. #2022R013984

ZONING: R3 5' MINIMUM SIDE YARD

30' MINIMUM FRONT YARD 15' MINIMUM REAR YARD

ALL UNDERGROUND SEWERS AND UTILITIES SHOWN ARE PLOTTED BY SCALE FROM DESIGN PLANS FURNISHED BY ENGINEER THE ACTUAL FIELD LOCATION MAY VARY.

CONC. DRIVEWAY:
PRIVATE WALK:
PUBLIC WALK: APRON: ADDITIONAL SOD: HANDICAP RAMPS: 787 ± Sq. Yd. N/A ± Sq. Ft. 819 ± Sq. Ft. 31 ± Sq. Ft. 235 ± Sq. Ft. 305 ± Sq. Ft. N/A ± Sq. Yd.

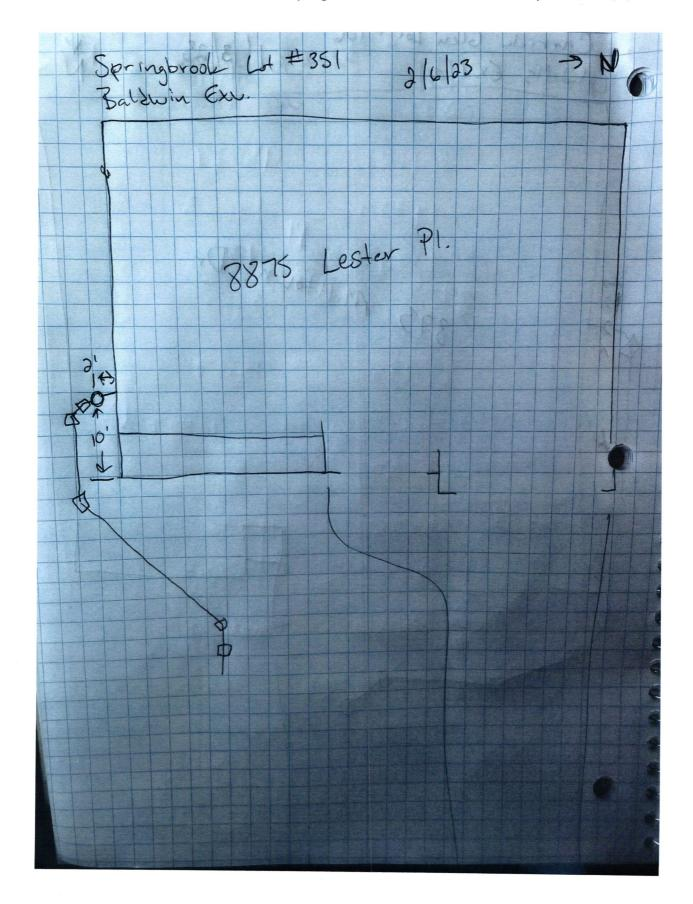
David J. Stoeppelwerth NOTE: THIS DRAWING IS FOR PERMITTING PURPOSES ONLY AND NOT INTENDED TO BE REPRESENTED AS A RETRACEMENT SURVEY, ORIGINAL SURVEY, ROUTE SURVEY, LOT SURVEY OR A SURVEYOR LOCATION REPORT OR ANY OTHER TYPE OF PROPERTY BOUNDARY ASSESSMENT. NO BOUNDARY CORNERS HAVE BEEN SET AND THEREFORE NO LIABILITY WILL BE ASSUMED FOR ANY USE OF THIS DATA FOR CONSTRUCTION OF NEW IMPROVEMENTS INCLUDING FENCES.


> 11/30/22 WMA what's below.


SIGNATURE.

DATE:

SIGNATURE REPRESENTS CONFIRMATION OF RECEIPT OF PLOT PLAN BY CUSTOMER







Lennar Corporation Lennar Homes of Indiana, LLC Indianapolis Division 11555 N Meridian St Ste 400 Carmle, IN 46032 C619286941928694

PAGE: 1 of 1

DATE: December 5, 2022 CHECK NUMBER: 1928694 AMOUNT PAID: \$760.00

00010 3942 (KS S) 22339 - 0001928694 NINNNNNNNN 3395100004203 XIP3C6 C FALL CREEK REGIONAL WASTE DISTRICT PO BOX 59 PENDLETON IN 46064



Vendor No: 12975753

Date	CO. #	Invoice Number	Payment Advice	Gross Amount	Discount	Net Amount
12/01/22	69372	69372710351 WS	MV-69372710351 WS	\$760.00	\$0.00	\$760.00
TOTALS			\$760.00	\$0.00	\$760.00	

PLEASE DETACH BEFORE DEPOSITING CHECK

Lennar Corporation Lennar Homes of Indiana, LLC Indianapolis Division 11555 N Meridian St Ste 400 Carmle, IN 46032

FALL CREEK REGIONAL WASTE DISTRICT

TO THE PO BOX 59

ORDER OF: PENDLETON, IN 46064

CHECK NUMBER

1928694

70-2322 719

December 5, 2022

*** VOID AFTER 180 DAYS ***

CHECK AMOUNT

\$760.00

EXACTLY *******760 DOLLARS AND 00 CENTS

Security features included.
Details on back.

JPMorgan Chase Bank, N.A. Chicago, IL

PAY



