#8302

attached

Fall Creek Regional Waste District 9378 S 650 W, P.O. Box 59, Pendleton, IN 46064 765-778-7544

Agreement for Sanitary Sewer Service

This Agreement made and entered into this	_day of, 20, between Fall Creek
provision of sanitary sewer service, and the assignm facilities for the premises located atSpringbrook L	ent of capacity in and connection to, the District's ot 340
Street Address: 8846 LESEV PL.	
	the mutual promises set out in this Agreement, the edged, agree as follows:
and the District's construction standards. District backfilling and final connection is material provision will cause all lines and appurtenant Applicant's expense. 2. The District shall have the right to enter upon inspect, repair, or replace any equipment use has an impact on said service. 3. The Applicant shall be responsible for all material for any any rate charge or fee may restermination of service to the property, the concent but not limited to, all attorney's fees and confused to the default, negles. 4. The District shall not be responsible for any unless said damages are due to default, negles. 5. If there is an available sanitary sewer within property owner shall be required to connect to the Applicant and District agree that the proconcerns the property and the terms of this and the same and the terms of this and the terms of the terms o	ost of which will be borne by Applicant, including, llection costs. damages as a result of any failure to supply service lect or culpability on the part of the District. three hundred (300) feet of the property line, the
,	nd the above provisions and agree to comply with said
FALL CREEK REGIONAL WASTE DISTRICT	APPLICANT
Signature 0	Signature
STATE OF INDIANA)) SS:	
COUNTY OF MADISON)	
SUBSCRIBED and sworn to before me this	day of, 20
My Commission Expires:	Signature
	Printed
	Notary Public Resident of County
*************	**************
nspector <u>Kyle</u> Date Inspected <u> </u>	Approved Rejected
Date Reinspected A	Approved Rejected
Notes: Size Pipe <u>6</u> Type Pipe <u>5D1Z</u> 35	
Basement Yes No No	Name to
Sump Pump <u>Yes No</u>	North
Downspout to Ground <u>Yes No</u> Septic Tank Pumped & Filled <u>Yes No</u>	
Contractor Baldwin Exv.	
Special Conditions	Drawing
Existing Home New Construction	t away
vew construction	A = 1 1 = -
	1 Dictore

STOEPPELWERTH

7965 East 106th Street, Fishers, IN 46038-2505 phone: 317.849.5935 fax: 317.849.5942

CONTROL# 105495 LEN

PARCEL#48-15-28-403-003.340-014

8846 LESTER PLACE

PENDLETON, IN 46064 AP

 $= 30^{\circ}$

JOB ID SPRINGBK7.340

LOT AREA: 8,710 DESIGN PAD=863.25

M.F.F.E.=863.4 M.F.P.G.=863.1

PROPOSED GRADE PER PLAN XX.X XX.XAB AS BUILT GRADE

S.S.D. SUB-SURFACE DRAIN SANITARY SEWER 6" AS BUILT SANITARY LATERAL 6" PROPOSED SANITARY LATERAL ASL STORM SEWER W 3/4" WATER CONNECTION WATER MAIN

SWALE

SANITARY MANHOLF

STORM MANHOLE

CURB INLET


FIRE HYDRANT

STREET TREE

DRAINAGE & UTILITY EASEMENT BUILDING LINE MINIMUM FINISHED FLOOR D.&U.E. B.L. M.F.F.E. M.F.P.G. MINIMUM FLOOD PROTECTION GRADE

60.9 61.9 67.00 10' D.&U.E 38.6' 50.6 16.00 PATIO 50.00 8.2 00 8 MODEL=ROCKWELL D F.F.ELEV.=864.04 (SLAB)(LH) 130.0 30 40.38 38, GAR 863.58 18.29 PSL 0 11.33 * PORCH 30 D.S.=1.0% 63.4 63.4 20' D.&U.E 20.00 CONC. DRIVE 125'± 143'± 46.0 20.0 63.1 63.1 67.00 5'SW PSL 9.0' R/W) **LESTER** 62.79 62.63 **PLACE** ,09 T.C.=862.35± T.C.=862.55±

PORCH DETAIL 1"=10 4.16 0.53 * PORCH 2.00 0.53 7.07 2.00'



ONOTE: THIS DRAWING IS FOR PERMITTING PURPOSES ONLY AND NOT INTENDED TO BE REPRESENTED AS A RETRACEMENT SURVEY, ORIGINAL SURVEY, ROUTE SURVEY, LOT SURVEY OR A SURVEYOR LOCATION REPORT OR ANY OTHER TYPE OF PROPERTY BOUNDARY ASSESSMENT. NO BOUNDARY CORNERS HAVE BEEN SET AND THEREFORE NO LIABILITY WILL BE ASSUMED FOR ANY USE OF THIS DATA FOR CONSTRUCTION OF NEW IMPROVEMENTS INCLUDING FENCES.

CONTRACTOR SHALL CUT 5' OFF OF LATERAL AND BEGIN FROM THAT POINT AND CONNECT TO HOUSE FOLLOWING PLOT PLAN

ALL UNDERGROUND SEWERS AND UTILITIES SHOWN ARE PLOTTED BY SCALE FROM DESIGN PLANS FURNISHED BY ENGINEER THE ACTUAL FIELD LOCATION MAY VARY.

BENCHMARK TOP OF CURB = 862.79

LOT 340 SPRINGBROOK SECTION 7

INST. #2022R013984 ZONING: R3

5' MINIMUM SIDE YARD 30' MINIMUM FRONT YARD


15' MINIMUM REAR YARD


CONC. DRIVEWAY: PRIVATE WALK: PUBLIC WALK: APRON: ADDITIONAL SOD: HANDICAP RAMPS

642 ± Sq. Yd. N/A ± Sq. Ft. 826 ± Sq. Ft. 26 ± Sq. Ft. 235 ± Sq. Ft. 305 ± Sq. Ft. N/A ± Sq. Yd.

SIGNATURE: DATE: SIGNATURE REPRESENTS CONFIRMATION OF RECEIPT OF PLOT PLAN BY CUSTOMER







Lennar Corporation Lennar Homes of Indiana, LLC Indianapolis Division 11555 N Meridian St Ste 400 Carmle, IN 46032 C619179681917968

PAGE: 1 of 1

DATE: November 14, 2022 CHECK NUMBER: 1917968 AMOUNT PAID: \$760.00

ODDD9 5272 CKS SD 22318 - DDD1917968 NNNNNNNNN 3185100DD14203 XIP3C6 C FALL CREEK REGIONAL WASTE DISTRICT PO BOX 59
PENDLETON IN 46064



Vendor No: 12975753

Date	CO. #	Invoice Number	Payment Advice	Gross Amount	Discount	Net Amount
11/09/22	69372	69372710340 WS	MV-69372710340 WS	\$760.00	\$0.00	\$760.00
		TOTALS		\$760.00	\$0.00	\$760.00



PLEASE DETACH BEFORE DEPOSITING CHECK

Lennar Corporation Lennar Homes of Indiana, LLC Indianapolis Division 11555 N Meridian St Ste 400 Carmle, IN 46032

CHECK

1917968

70-2322 719

November 14, 2022

*** VOID AFTER 180 DAYS ***

PAY FALL CREEK REGIONAL WASTE DISTRICT TO THE PO BOX 59

PENDLETON, IN 46064

CHECK AMOUNT

\$760.00

EXACTLY *******760 DOLLARS AND 00 CENTS

Security features included.
Details on back.

JPMorgan Chase Bank, N.A. Chicago, IL

ORDER OF:

Authorized Signature