#8219

## **Fall Creek Regional Waste District** 9378 S 650 W, P.O. Box 59, Pendleton, IN 46064

765-778-7544

## **Agreement for Sanitary Sewer Service**

This Agreement made and entered into this Olday of Regional Waste District ("District") and Some facilities for the premises located at Spring Wank Street Address: 8737 Laster FL.	city in and connection to, the District's					
Now therefore, the parties, in consideration of the mutual promises set out in this Agreement, the receipt and sufficiency of which is hereby acknowledged, agree as follows:						
<ol> <li>The Applicant agrees that all workmanship and materials shall conform to all District ordinances and the District's construction standards. District must accept and approve all work and materials before backfilling and final connection is made to the sewer mains. Any violation of this provision will cause all lines and appurtenances in violation to be removed and replaced at the Applicant's expense.</li> <li>The District shall have the right to enter upon the Applicant's premises at all reasonable times to inspect, repair, or replace any equipment used in connection with the District's service or which has an impact on said service.</li> <li>The Applicant shall be responsible for all monthly user rates, capacity charges, and tap fees. The failure to pay any rate charge or fee may result in a lien against the property and/or the termination of service to the property, the cost of which will be borne by Applicant, including, but not limited to, all attorney's fees and collection costs.</li> <li>The District shall not be responsible for any damages as a result of any failure to supply service unless said damages are due to default, neglect or culpability on the part of the District.</li> <li>If there is an available sanitary sewer within three hundred (300) feet of the property line, the property owner shall be required to connect to the District's sanitary sewer system.</li> <li>The Applicant and District agree that the provision of sanitary sewer service touches and concerns the property and the terms of this Agreement bind the District and Applicant and their heirs, executors, administrators, personal representatives, successors, agents, attorneys, assigns, designees, and transferees.</li> </ol>						
The parties hereto have read and fully understand the above provisions and agree to comply with said provisions.						
FÁLL OREEK REGIONAL WASTE DISTRICT Signature	APPLICANT Signature					
	Signature					
STATE OF INDIANA ) ) SS: COUNTY OF MADISON )						
SUBSCRIBED and sworn to before me this day of	, 20					
My Commission Expires: Signature						
Printed						
No Re	sident of County ********					
Reason for Rejecton Date Inspected Approved	Rejected					
Notes: Date Reinspected Approved	Rejected					
Size Pipe 617 Type Pipe 35						
Basement <u>Yes No</u> Sump Pump <u>Yes No</u>	North					
Downspout to Ground <u>Yes No</u> Septic Tank Pumped & Filled <u>Yes No</u>						
Septic Tank Pumped & Filled <u>Yes No</u> Contractor <u>Baldenin ex</u> Special Conditions	Drawing					
Existing Home New Construction						
New Construction	2 7. 20					
	a planta					
	appeal					

## 、STOEPPELWERTH

CONTROL# 104816 LEN

7965 East 106th Street, Fishers, IN 46038-2505 phone: 317.849.5935 fax: 317.849.5942

PARCEL#48-15-28-403-001.364-014 8737 LESTER PLACE

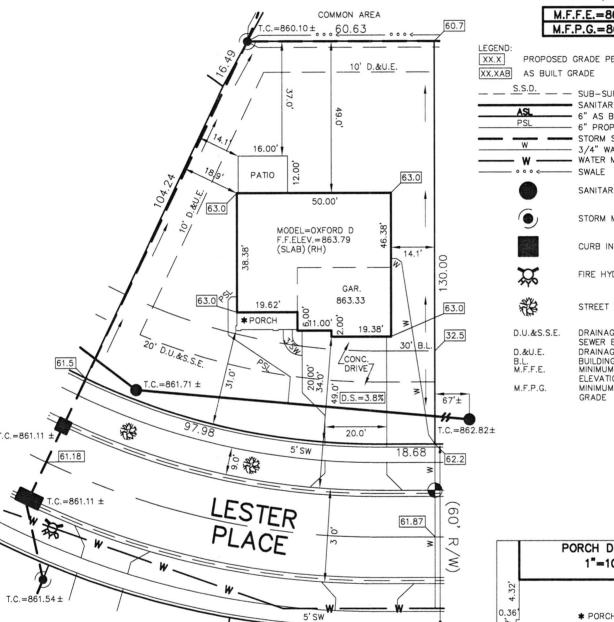
PENDLETON, IN 46064

1" = 30'

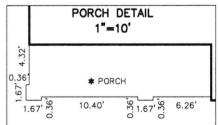
JOB ID SPRINGBK7.364

LOT AREA: 11,266 Sq. Ft.

M.F.F.E.=862.7 M.F.P.G.=862.7



PROPOSED GRADE PER PLAN - SUB-SURFACE DRAIN SANITARY SEWER
6" AS BUILT SANITARY LATERAL
6" PROPOSED SANITARY LATERAL STORM SEWER 3/4" WATER CONNECTION WATER MAIN SANITARY MANHOLE STORM MANHOLE CURB INLET FIRE HYDRANT STREET TREE DRAINAGE, UTILITY & SANITARY SEWER EASEMENT DRAINAGE & UTILITY EASEMENT BUILDING LINE MINIMUM FINISHED FLOOR ELEVATION MINIMUM FLOOD PROTECTION



10.40'
STOEPPELATING

BENCHMARK TOP OF CURB = 861.87

LOT 364 SPRINGBROOK SECTION

INST. #2022R013984 ZONING: R3

5' MINIMUM SIDE YARD

30' MINIMUM FRONT YARD

15' MINIMUM REAR YARD

ALL UNDERGROUND SEWERS AND UTILITIES SHOWN ARE PLOTTED BY SCALE FROM DESIGN PLANS FURNISHED BY ENGINEER THE ACTUAL FIELD LOCATION MAY VARY.

CONC. DRIVEWAY:
PRIVATE WALK:
PUBLIC WALK: APRON: ADDITIONAL SOD: HANDICAP RAMPS

990 ± Sq. Yd. N/A ± Sq. Ft. 888 ± Sq. Ft. 29 ± Sq. Ft. 491 ± Sq. Ft. 305 ± Sq. Ft. N/A ± Sq. Yd.

DATE:

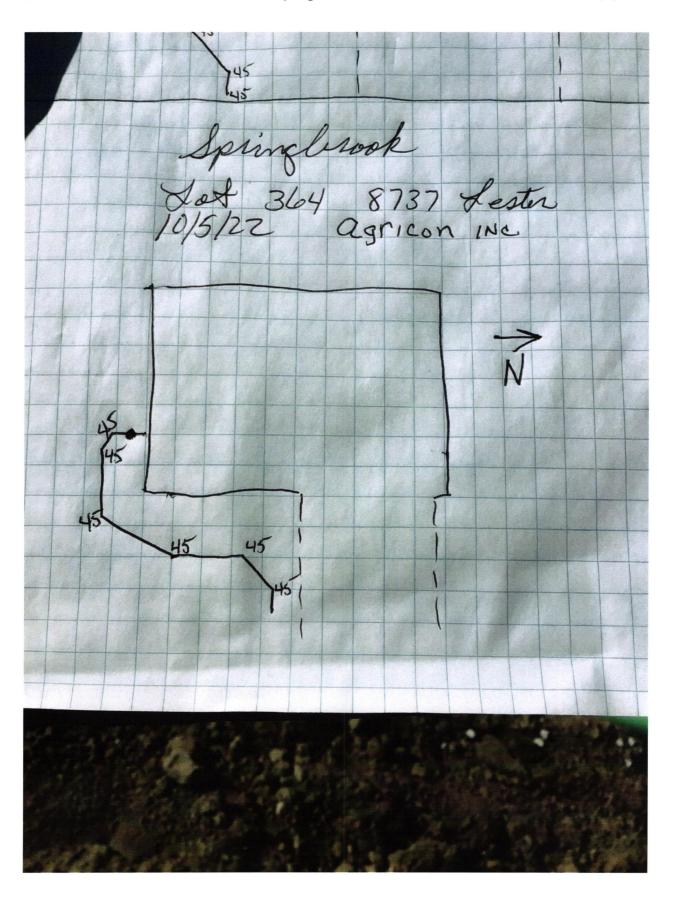
NOTE: THIS DRAWING IS FOR PERMITTING PURPOSES ONLY AND NOT INTENDED TO BE REPRESENTED AS A RETRACEMENT SURVEY, ORIGINAL SURVEY, ROUTE SURVEY, LOT SURVEY OR A SURVEYOR LOCATION REPORT OR ANY OTHER TYPE OF PROPERTY BOUNDARY ASSESSMENT. NO BOUNDARY CORNERS HAVE BEEN SET AND THEREFORE NO LIABILITY WILL BE ASSUMED FOR ANY USE OF THIS DATA FOR CONSTRUCTION OF NEW IMPROVEMENTS INCLUDING FENCES.


1ST REV ADD REC INFO 08/25/22 JDB 08/12/22 NSH




SIGNATURE:

SIGNATURE REPRESENTS CONFIRMATION OF RECEIPT OF PLOT PLAN BY CUSTOMER







Lennar Corporation Lennar Homes of Indiana, LLC Indianapolis Division 11555 N Meridian St Ste 400 Carmle, IN 46032

C618665681866568 > pring prook 2004

PAGE: 1 of 1

DATE: August 22, 2022 CHECK NUMBER: 1866568 AMOUNT PAID: \$760.00

DDDD3 3049 CK2 2D 55534 - DDDT9PP2PP NNNNNNNNN 5342700004503 XIb3CP C FALL CREEK REGIONAL WASTE DISTRICT PO BOX 59 PENDLETON IN 46064

Vendor No: 12975753

Date	CO. #	Invoice Number	Payment Advice	Gross Amount	Discount	Net Amount
08/15/22	69372	69372710364 WS	MV-69372710364 WS	\$760.00	\$0.00	\$760.00
	TOTALS		\$760.00	\$0.00	\$760.00	

Just 013289

PLEASE DETACH BEFORE DEPOSITING CHECK

Lennar Corporation Lennar Homes of Indiana, LLC Indianapolis Division 11555 N Meridian St Ste 400 Carmle, IN 46032

PO BOX 59 ORDER OF: PENDLETON, IN 46064

FALL CREEK REGIONAL WASTE DISTRICT

CHECK NUMBER

1866568

70-2322 719

August 22, 2022

\*\*\* VOID AFTER 180 DAYS \*\*\*

CHECK AMOUNT

\$760.00

EXACTLY \*\*\*\*\*\*\*760 DOLLARS AND 00 CENTS

JPMorgan Chase Bank, N.A. Chicago, IL

PAY TO THE

Authorized Signature