#7126

Fall Creek Regional Waste District 9378 S 650 W, P.O. Box 59, Pendleton, IN 46064 765-778-7544

### **Agreement for Sanitary Sewer Service**

This Agreement made and entered into this 21 day of Segional Waste District ("District") and LENNAR HOMES provision of sanitary sewer service, and the assignment of capacity	("Applicant") regarding the
facilities for the premises located at Springbrook Lot 81	•
Street Address: 8675 Winter PL Plud Leto	2
<b>Now therefore,</b> the parties, in consideration of the mutual preceipt and sufficiency of which is hereby acknowledged, agree a	
<ol> <li>The Applicant agrees that all workmanship and materials and the District's construction standards. District must are before backfilling and final connection is made to the sex provision will cause all lines and appurtenances in violat Applicant's expense.</li> <li>The District shall have the right to enter upon the Applic inspect, repair, or replace any equipment used in connect has an impact on said service.</li> <li>The Applicant shall be responsible for all monthly user refailure to pay any rate charge or fee may result in a lien at termination of service to the property, the cost of which you but not limited to, all attorney's fees and collection costs.</li> <li>The District shall not be responsible for any damages as a unless said damages are due to default, neglect or culpab.</li> <li>If there is an available sanitary sewer within three hundred property owner shall be required to connect to the District.</li> <li>The Applicant and District agree that the provision of sar concerns the property and the terms of this Agreement bit heirs, executors, administrators, personal representatives, designees, and transferees.</li> </ol>	ccept and approve all work and materials wer mains. Any violation of this ion to be removed and replaced at the ant's premises at all reasonable times to tion with the District's service or which ates, capacity charges, and tap fees. The against the property and/or the will be borne by Applicant, including, a result of any failure to supply service ility on the part of the District. and (300) feet of the property line, the et's sanitary sewer system.  Initiary sewer service touches and and the District and Applicant and their
The parties hereto have read and fully understand the above provisions.  FALL CREEK REGIONAL WASTE DISTRICT	provisions and agree to comply with said  APPLICANT
Signature Signature	Signature
STATE OF INDIANA )	
) SS: COUNTY OF MADISON )	
	Sept., 20 D elif & Anderson chel & Anderson ary Public ident of Wallow County
*******************	********
Inspector <u>SN</u> Date Inspected ///5/20 Approved 1	Rejected
Notes: Size Pipe 6 '' Type Pipe 35	Rejected
Basement <u>Yes No</u>	North
Sump Pump <u>Yes No</u> Downspout to Ground <u>Yes No</u>	LU
Septic Tank Pumped & Filled <u>Yes No</u>	
ContractorSq.   W \ \ \ \ \ \ \ \ \ \ \ \ \ \ \ \ \ \	Donnie
Existing Home	
New Construction	2 2 4 725
	a pierure
	attendico

# 、STOEPPĒLWERTH

7965 East 106th Street, Fishers, IN 46038-2505 phone: 317.849.5935 fax: 317.849.5942

JOB ID SPRINGBK2.81

CONTROL# 93753 LEN

PARCEL#N/A

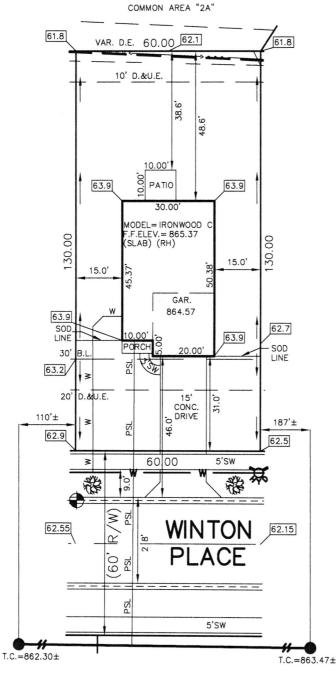
8675 WINTON PLACE PENDLETON, IN 46064



1" = 30'

LOT AREA: 7,800 Sq. Ft.

> M.F.F.E.=863.7 M.F.P.G.=863.7



LEGEND: PROPOSED GRADE PER PLAN XX.XAB AS BUILT GRADE S.S.D. - SUB-SURFACE DRAIN SANITARY SEWER
6" AS BUILT SANITARY LATERAL
6" PROPOSED SANITARY LATERAL
STORM SEWER ASL W 3/4" WATER CONNECTION WATER MAIN W SWALE SANITARY MANHOLE STORM MANHOLE CURB INLET FIRE HYDRANT

STREET TREE

D.&U.E. D.E. B.L. M.F.F.E. M.F.P.G.

VAR.

DRAINAGE & UTILITY EASEMENT DRAINAGE EASEMENT BUILDING LINE MINIMUM FINISHED FLOOR ELEVATION MINIMUM FLOOD PROTECTION GRADE VARIABLE

ALL UNDERGROUND SEWERS AND UTILITIES SHOWN ARE PLOTTED BY SCALE FROM DESIGN PLANS FURNISHED BY ENGINEER THE ACTUAL FIELD LOCATION MAY VARY.

LOT 81 SPRINGBROOK SECTION

INST. #(UNRECORDED) ZONING: R3

5' MINIMUM SIDE YARD 30' MINIMUM FRONT YARD 15' MINIMUM REAR YARD

THIS PLOT PLAN WAS PREPARED FROM AN UNRECORDED PLAT AND IS SUBJECT TO CHANGE

BENCHMARK TOP OF CURB=862.55

209 ± Sq. Yd. 4,254 ± Sq. Ft. 600 ± Sq. Ft. SOD: SEEDING: SEED IN EASEMENT: CONC. DRIVEWAY: 480 ± Sq. Ft. PRIVATE WALK:
PUBLIC WALK:
APRON:
ADDITIONAL SOD TO:
REAR EASEMENT 26 ± Sq. Ft. 225 ± Sq. Ft. 235 ± Sq. Ft. 406 ± Sq. Yd.

SIGNATURE

HANDICAP RAMPS:

SIGNATURE REPRESENTS CONFIRMATION OF RECEIPT OF PLOT PLAN BY CUSTOMER

DATE:

0

No. STATE OF SURVENIENT SURVENIEN

David J. Stoeppelwerth

NOTE: THIS DRAWING IS NOT INTENDED TO BE REPRESENTED AS A RETRACEMENT OR ORIGINAL BOUNDARY SURVEY A ROUTE SURVEY OR A SURVEYOR LOCATION REPORT.



## STOEPPELWERTH

AIWAYSON

7965 East 106th Street, Fishers, IN 46038-2505 phone: 317.849.5935 fax: 317.849.5942

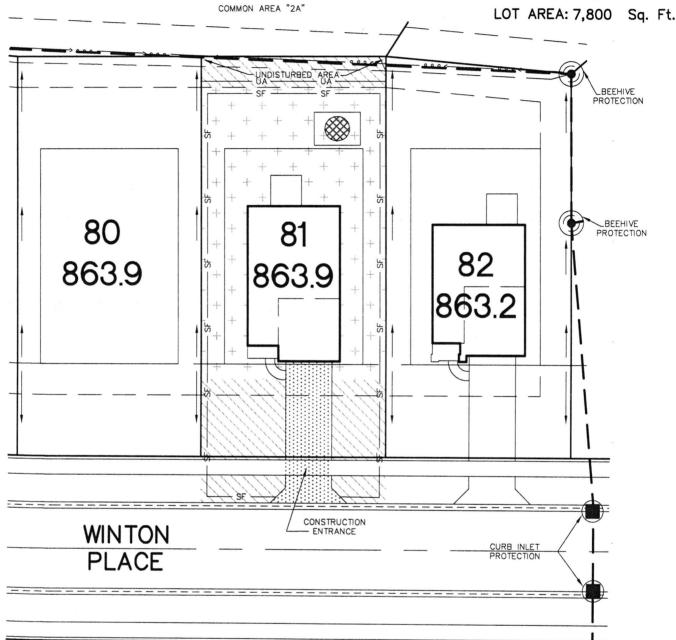
JOB ID SPRINGBK2.81

CONTROL# 93753 LEN

8675 WINTON PLACE PENDLETON, IN 46064



1" = 30'



LEGEND:

SF SILT FENCE
UNDISTURBED AREA
H DENOTES TEMPORARY SEEDING



DENOTES PERMANENT SEEDING & MULCHING AREAS



DENOTES SEEDING W/FIBER BLANKET



STONE CONSTRUCTION ENTRANCE



SOIL STOCKPILE

THIS LOT LIES IN ZONE: X
COMMUNITY PANEL: # 18095C0305 E
DATE: JUNE 6, 2014

Lennar Homes of Indiana, Inc. 9025 North River Road, Ste. 100 Indianapolis, IN 46240

> LOT 81 SPRINGBROOK SECTION 2

INST. #(UNRECORDED)
ZONING: R3

5' MINIMUM SIDE YARD 30' MINIMUM FRONT YARD 15' MINIMUM REAR YARD

THIS PLOT PLAN WAS PREPARED FROM AN UNRECORDED PLAT AND IS SUBJECT TO CHANGE.




I HEREBY CERTIFY THAT THE DRAINAGE WAYS, PAD ELEVATIONS, AND EROSION AND SEDIMENT CONTROL MEASURES ARE CONSISTENT WITH THE OVERALL DEVELOPMENT PLANS.

David J. Stoeppelwerth

NOTE: THIS DRAWING IS NOT INTENDED TO BE REPRESENTED AS A RETRACEMENT OR ORIGINAL BOUNDARY SURVEY, A ROUTE SURVEY OR A SURVEYOR LOCATION REPORT.









1018652	23 Lennar Homes of Indiana Inc		JPMorgan Chase Bank N.A. 900000.1010.114	STUB CHECK NO. 1484807 1 of 1 DATE 09/01/20			
CO. #	NUMBER DATE	DATE	PAYMENT ADVICE	GROSS	DISCOUNT	VET	
69365	69365710081 WS	082520 MV-	Sewer	\$760.00	\$0.00	\$760.00	
	The state of the section of the sect		10c+ 011371				
	The same of the same						
12975753	Fall Creek Regional Waste District	PC	Box 59 Idleton IN 46064	\$760.00	\$0.00	\$760.00	

Lennar Homes of Indiana Inc	JPMorgan Chase Bank N.A.			
9025 N River Rd Ste 100	Chicago, IL		Void if over 180 days 70-2322 719	
Indianapolis, IN 46240				
		DATE	AMO	UNT
PAY	```	09/01/20	S****	***760.00
SEVEN HUNDRED SIXTY AND 00/100 ****************	*************	*****		

DOLLARS

Fall Creek Regional Waste District PO Box 59

TO THE ORDER OF

Pendleton IN 46064

THE FACE OF THIS CHECK HAS A BLUE AND GREEN BACKGROUND - ANY OTHER COLORS MAY BE EVIDENCE OF CHEMICAL ALTERATION OR ERASURE - SEE REVERSE SIDE FOR MORE SAFETY FE TURES.