#8397

Fall Creek Regional Waste District 9378 S 650 W, P.O. Box 59, Pendleton, IN 46064 765-778-7544

Agreement for Sanitary Sewer Service

This Agreement made and entered into this <u>O</u> day of <u>C</u> Regional Waste District ("District") and <u>Lennar Homes</u> provision of sanitary sewer service, and the assignment of capacifacilities for the premises located at <u>Springbrook Lot 417</u>	("Applicant") regarding the						
Street Address: 8654 Jripp Rd.	•						
Now therefore, the parties, in consideration of the mutual preceipt and sufficiency of which is hereby acknowledged, agree							
 The Applicant agrees that all workmanship and materials shall conform to all District ordinances and the District's construction standards. District must accept and approve all work and materials before backfilling and final connection is made to the sewer mains. Any violation of this provision will cause all lines and appurtenances in violation to be removed and replaced at the Applicant's expense. The District shall have the right to enter upon the Applicant's premises at all reasonable times to inspect, repair, or replace any equipment used in connection with the District's service or which has an impact on said service. The Applicant shall be responsible for all monthly user rates, capacity charges, and tap fees. The failure to pay any rate charge or fee may result in a lien against the property and/or the termination of service to the property, the cost of which will be borne by Applicant, including, but not limited to, all attorney's fees and collection costs. The District shall not be responsible for any damages as a result of any failure to supply service unless said damages are due to default, neglect or culpability on the part of the District. If there is an available sanitary sewer within three hundred (300) feet of the property line, the property owner shall be required to connect to the District's sanitary sewer system. The Applicant and District agree that the provision of sanitary sewer service touches and concerns the property and the terms of this Agreement bind the District and Applicant and their heirs, executors, administrators, personal representatives, successors, agents, attorneys, assigns, designees, and transferees. 							
The parties hereto have read and fully understand the above provisions. FALL CREEK REGIONAL WASTE DISTRICT	APPLICANT						
Signature	Signature						
STATE OF INDIANA)) SS:							
COUNTY OF MADISON)							
SUBSCRIBED and sworn to before me this day of	, 20						
My Commission Expires: Signature							
Printed_							
Re							
Notes: Size Pipe U 36 Basement Yes No							
Sump Pump <u>Yes No</u>	North						
Downspout to Ground <u>Yes No</u> Septic Tank Pumped & Filled <u>Yes No</u> Contractor	Downson						
Special Conditions	Drawing +						
Existing Home New Construction	+						
	1 PICTURE						
	attached						

STOEPPELWERTH

7965 East 106th Street, Fishers, IN 46038-2505

phone: 317.849.5935 fax: 317.849.5942

CONTROL# 107438 LEN

JOB ID SPRINGBK8.417

PARCEL#48-15-28-403-008.417-014

8654 TRIPP ROAD PENDLETON, IN 46064



1" = 30'

Sq. Ft. LOT AREA: 7,800

DESIGN PAD=863.8 AS-BUILT PAD=864.3

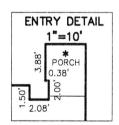
M.F.F.E.=864.1

LEGEND: PROPOSED GRADE PER PLAN XXX XX.XAB AS BUILT GRADE

S.S.D. SUB-SURFACE DRAIN
SANITARY SEWER
6" AS BUILT SANITARY LATERAL
6" PROPOSED SANITARY LATERAL STORM SEWER 3/4" WATER CONNECTION WATER MAIN W

DRAINAGE & UTILITY EASEMENT BUILDING LINE MINIMUM FINISHED FLOOR ELEVATION MINIMUM FLOOD PROTECTION GRADE

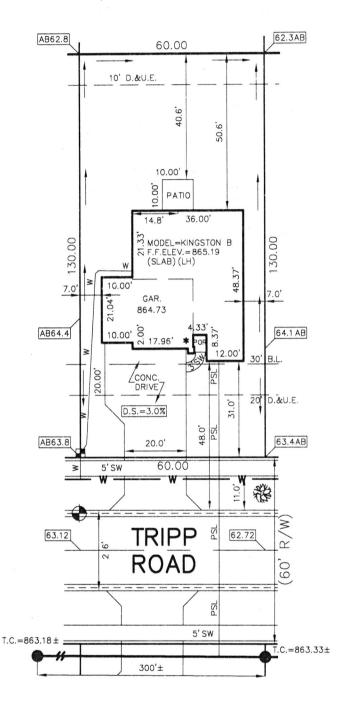
M.F.P.G.=864.1 w · SWALE. SANITARY MANHOLE STORM MANHOLE CURB INLET FIRE HYDRANT 卷 STREET TREE WATER METER D.&U.E. B.L. M.F.F.E. M.F.P.G.





NOTE: THIS DRAWING IS FOR PERMITTING PURPOSES ONLY AND NOT INTENDED TO BE REPRESENTED AS A RETRACEMENT SURVEY, ORIGINAL SURVEY, ROUTE SURVEY, LOT SURVEY OR A SURVEYOR LOCATION REPORT OR ANY OTHER TYPE OF PROPERTY BOUNDARY ASSESSMENT. NO BOUNDARY CORNERS HAVE BEEN SET AND THEREFORE NO LIABILITY WILL BE ASSUMED FOR ANY USE OF THIS DATA FOR CONSTRUCTION OF NEW IMPROVEMENTS INCLUDING FENCES.

06/12/23 NSH what's below. Call before you dig.



BENCHMARK TOP OF CURB=863.12

LOT 417 SPRINGBROOK SECTION 8

INST. #2023R006746 ZONING: R3

5' MINIMUM SIDE YARD

30' MINIMUM FRONT YARD 15' MINIMUM REAR YARD

ALL UNDERGROUND SEWERS AND UTILITIES SHOWN ARE PLOTTED BY SCALE FROM DESIGN PLANS FURNISHED BY ENGINEER THE ACTUAL FIELD LOCATION MAY VARY.

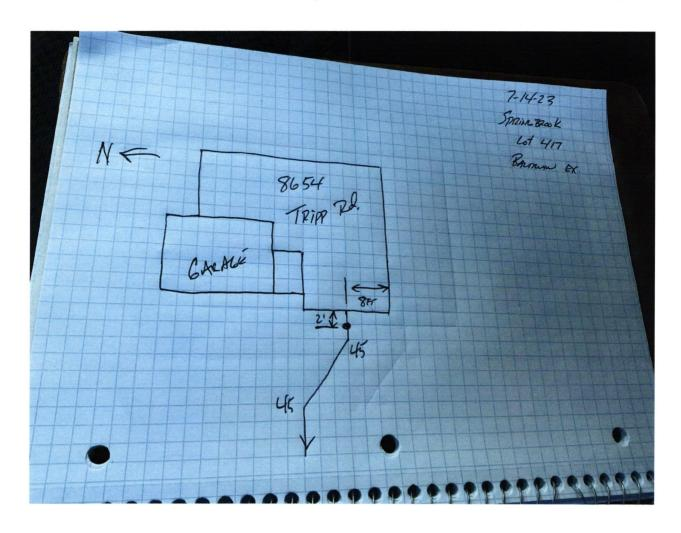
CONC. DRIVEWAY:
PRIVATE WALK:
PUBLIC WALK:
APRON:
ADDITIONAL SOD:
HANDICAP RAMPS:

602 ± Sq. Yd. N/A ± Sq. Ft. 872 ± Sq. Ft. 23 ± Sq. Ft. 200 ± Sq. Ft. 345 ± Sq. Ft. N/A ± Sq. Yd.

SIGNATURE:

DATE:

SIGNATURE REPRESENTS CONFIRMATION OF RECEIPT OF PLOT PLAN BY CUSTOMER





Lennar Corporation Lennar Homes of Indiana, LLC Indianapolis Division 11555 N Meridian St Ste 400 Carmel, IN 46032

C620427022042702

PAGE: 1 of 1

DATE: June 12, 2023 CHECK NUMBER: 2042702 AMOUNT PAID: \$760.00

FALL CREEK REGIONAL WASTE DISTRICT PO BOX 59 PENDLETON IN 46064



Vendor No: 12975753

Date	CO. #	Invoice Number	Payment Advice	Gross Amount	Discount	Net Amount
06/05/23	69365	69365710417 WS	MV-69365710417 WS	\$760.00	\$0.00	\$760.00
TOTALS		\$760.00	\$0.00	\$760.00		



PLEASE DETACH BEFORE DEPOSITING CHECK

Lennar Corporation Lennar Homes of Indiana, LLC Indianapolis Division 11555 N Meridian St Ste 400 Carmel, IN 46032

CHECK NUMBER

2042702

70-2322 719

June 12, 2023

*** VOID AFTER 180 DAYS ***

FALL CREEK REGIONAL WASTE DISTRICT PAY PO BOX 59 TO THE

ORDER OF: PENDLETON, IN 46064

CHECK AMOUNT

\$760.00

EXACTLY *******760 DOLLARS AND 00 CENTS

JPMorgan Chase Bank, N.A. Chicago, IL

Authorized Signature