#7289

## Fall Creek Regional Waste District

9378 S 650 W, P.O. Box 59, Pendleton, IN 46064 765-778-7544

## **Agreement for Sanitary Sewer Service**

This Agreement made and entered into this 5 day of 4004 Regional Waste District ("District") and D.R. Horton provision of sanitary sewer service, and the assignment of capacity in ar facilities for the premises located at Carrick Glen Lot 71	("Applicant") regarding the					
Street Address: 30te Dinerick Day						
<b>Now therefore,</b> the parties, in consideration of the mutual promises receipt and sufficiency of which is hereby acknowledged, agree as follows:	set out in this Agreement, the ws:					
<ol> <li>The Applicant agrees that all workmanship and materials shall conform to all District ordinances and the District's construction standards. District must accept and approve all work and materials before backfilling and final connection is made to the sewer mains. Any violation of this provision will cause all lines and appurtenances in violation to be removed and replaced at the Applicant's expense.</li> </ol>						
2. The District shall have the right to enter upon the Applicant's premises at all reasonable times to inspect, repair, or replace any equipment used in connection with the District's service or which has an impact on said service.						
3. The Applicant shall be responsible for all monthly user rates, capacity charges, and tap fees. The failure to pay any rate charge or fee may result in a lien against the property and/or the termination of service to the property, the cost of which will be borne by Applicant, including,						
<ul><li>but not limited to, all attorney's fees and collection costs.</li><li>4. The District shall not be responsible for any damages as a result</li></ul>	of any failure to supply service					
unless said damages are due to default, neglect or culpability on the part of the District.  5. If there is an available sanitary sewer within three hundred (300) feet of the property line, the property owner shall be required to connect to the District's sanitary sewer system.						
6. The Applicant and District agree that the provision of sanitary se concerns the property and the terms of this Agreement bind the l heirs, executors, administrators, personal representatives, succes designees, and transferees.	ewer service touches and District and Applicant and their					
The parties hereto have read and fully understand the above provision provisions.	ons and agree to comply with said					
Thether E. Millyle	ICANT					
Signature 0 Signat	ture –					
STATE OF INDIANA ) ) SS:						
COUNTY OF MADISON )						
SUBSCRIBED and sworn to before me this 5 day of May, 20 21						
My Commission Expires: Signature Kachel	E. Anderson					
RACHEL ELAINE ANDERSON NOTARY PUBLIC-STATE OF INDIANA MADISON COUNTY MY COMM. EXPIRES OCTOBER 23, 2021 Notary Public Notary Public						
Resident of	Madish County					
TTTTTTTTTTTTTTTTTTTTTTTTTTTTTTTTTTTTTT						
Inspector Or Date Inspected 9-1-21 Approved Reason for Rejecton	ejected					
Date Reinspected Approved Rejected						
Notes:	-					
Size Pipe Type Pipe PVC 35						
Basement Yes No	North 1					
Sump Pump Yes No						
Downspout to Ground Yes No						
Septic Tank Pumped & Filled <u>Yes No</u> Contractor	\					
	muline					

Existing Home \_\_\_\_\_\_
New Construction \_\_\_\_

8-

## STOEPPELW ERTH

ALWAYS ON

7965 East 106th Street, Fishers, IN 46038-2505 phone: 317.849.5935 fax: 317.849.5942


64.00

10' D.&U.E.

71.8 AB

JOB ID CARG2.71

CONTROL# 97829 DRH



1" = 30' LOT AREA: 7,360 Sq. Ft.

LOT COVERAGE=35.2%

M.L.A.G.=872.4

M.F.F.=872.9

EGEND:

XX.X

PROPOSED GRADE PER PLAN

XX.XAB

AS BUILT GRADE

S.S.D. — SUB-SURFACE DRAIN

SANITARY SEWER

## SANITARY LATERAL

6" AS BUILT SANITARY LATERAL

6" PROPOSED SANITARY LATERAL

STORM SEWER

3/4" WATER CONNECTION

WATER MAIN

SWALE

SANITARY MANHOLE

CURB INLET

FIRE HYDRANT

WATER METER

EMERGENCY FLOOD ROUTE

D.U. &S.S.E. DRAINAGE, UTILITY & SANITARY
SEWER EASEMENT
L.M.A.E. LANDSCAPE, MAINTENANCE
ACCESS EASEMENT
D. &U.E. BUILDING LINE
G.B.L. GARGE BUILDING LINE
VAR. VARIABLE
MINIMUM LOWEST ADJACENT

STORM MANHOLE

M.L.A.G. MINIMUM LOWEST ADJACENT GRADE M.F.F. MINIMUM FINISHED FLOOR

32.7 115.00 12.00 12.00 PATIO 72.5 72.5 COMMON AREA#4 VAR. D.U.&L.M.A.E. 72.2 48.00 MODEL= MCKINLEY CARRIAGE F.F.ELEV.= 873.50 (SLAB) (RH) 71.7 8 42.33 72.5 8.0 GAR. 872.83 72.5 SOD LINE 25' G.B. 20' <u>B.L.</u> 20' D.U.&S.S.E 26.0'12.0' CONC. DRIVE / 128'± 194'± 71.1 71.6 T.C.=871.70 AS BUILT T.C.=871.90± 64.00 5' SW ⋛ LIMERICK 70.95 71.39 2 w 💥 5' SW

71.4 AB

CONTRACTOR SHALL CUT 4' OFF OF LATERAL AND BEGIN FROM THAT POINT AND CONNECT TO HOUSE FOLLOWING PLOT PLAN.

## LOT 71 CARRICK GLEN SECTION 2


INST. #2021R000943
ZONING: SINGLE FAMILY
5' MINIMUM SIDE YARD
15' MINIMUM REAR YARD
50% MAXIMUM LOT COVERAGE

BENCHMARK

TOP OF CASTING = 871.70

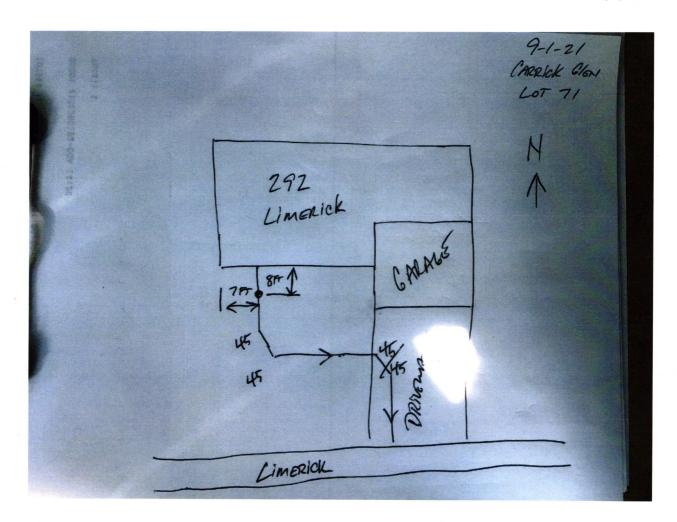
ALL UNDERGROUND SEWERS AND UTILITIES SHOWN ARE PLOTTED BY SCALE FROM DESIGN PLANS FURNISHED BY ENGINEER THE ACTUAL FIELD LOCATION MAY VARY.

SOD: 1,592  $\pm$  Sq. Ft. 3,312  $\pm$  Sq. Ft. CONC. DRIVEWAY: 1,005  $\pm$  Sq. Ft. PRIVATE WALK:  $54 \pm$  Sq. Ft.  $230 \pm$  Sq. Ft. 230  $\pm$  Sq. Ft.



NOTE: THIS DRAWING IS NOT INTENDED TO BE REPRESENTED AS A RETRACEMENT OR ORIGINAL BOUNDARY SURVEY SURVEY OR A SURVEYOR LOCATION REPORT.









**Check Number** Date

1277706 04/07/21

DRH Inc. Controlled Dish

DKII IIIC	. Controlled	DISD		Stub 1 of 1			2720128
PO Numb	Invoice Number	Subdv Lot#	Lot Address	Cost Cde Legal Desc	Gross	Deductions	Amount Paid
	CG71SEWER	55516 0071	0071 TBD		760.00		760.00
					760.00		760.00

THIS CHECK IS PRINTED IN RED AND BLUE INK ON THE FACE ON CHEMICAL AND BLEACH REACTIVE PAPER WITH INVISIBLE FLUORESCENT FIBERS AND BASKETWEAVE ON BACK

DRHORTON :

JP Morgan Chase Bank, N.A.

**Check Number** 

Date

1277706

**DRH Inc. Controlled Disb** 1341 Horton Circle Arlington, TX 76011

Syracuse, NY

50-937 213

\$\*\*\*\*\*\*760.00 04/07/21

Void after 6 months from date of issue

Amount

2720128

Pay To The Order Of: FALL CREEK REGIONAL WASTE DISTRICT 9378 SOUTH 650 WEST PENDLETON IN 46064

fact 011687