#7272

Fall Creek Regional Waste District 9378 S 650 W, P.O. Box 59, Pendleton, IN 46064 765-778-7544

## **Agreement for Sanitary Sewer Service**

provision of sanitary sewer service, and the assignment of capa facilities for the premises located at Carrick	("Applicant") regarding the acity in and connection to, the District's  Glen Lot 54
Street Address: 230 Kimerick Kane Penal	Leton Ty YLECIEY
Now therefore, the parties, in consideration of the mutual receipt and sufficiency of which is hereby acknowledged, agree	promises set out in this Agreement, the e as follows:
<ol> <li>The Applicant agrees that all workmanship and material and the District's construction standards. District must before backfilling and final connection is made to the sprovision will cause all lines and appurtenances in viol Applicant's expense.</li> <li>The District shall have the right to enter upon the Applinspect, repair, or replace any equipment used in connection has an impact on said service.</li> <li>The Applicant shall be responsible for all monthly user failure to pay any rate charge or fee may result in a lier termination of service to the property, the cost of which but not limited to, all attorney's fees and collection cost.</li> <li>The District shall not be responsible for any damages a unless said damages are due to default, neglect or culpated in the property owner shall be required to connect to the District.</li> <li>The Applicant and District agree that the provision of standard connections and the terms of this Agreement heirs, executors, administrators, personal representative designees, and transferees.</li> </ol>	accept and approve all work and materials sewer mains. Any violation of this lation to be removed and replaced at the licant's premises at all reasonable times to ection with the District's service or which rates, capacity charges, and tap fees. The against the property and/or the will be borne by Applicant, including, sts.  as a result of any failure to supply service ability on the part of the District. In dred (300) feet of the property line, the rict's sanitary sewer system.  Sanitary sewer service touches and bind the District and Applicant and their
The parties hereto have read and fully understand the above provisions.	e provisions and agree to comply with said
FALL CREEK REGIONAL WASTE DISTRICT	APPLICANT
Signature	Signature
STATE OF INDIANA ) ) SS: COUNTY OF MADISON )	
SUBSCRIBED and sworn to before me this day of	0c+ ,20 <u>2</u> 0
NOTARY PUBLIC-STATE OF INDIANA MADISON COUNTY MY COMM. EXPIRES OCTOBER 23, 2021  NOTARY PUBLIC STATE OF INDIANA MADISON COUNTY NOTARY PUBLIC STATE OF INDIANA MA	Cachel E. Anderson  Cotary Public  Desident of Maduson County
Inspector $\frac{1}{2}$ Date Inspected $\frac{1}{2}$ Approved	********
Reason for Rejecton Approved	Rejected
Notes:	
Size Pipe 6 Type Pipe 3 5 September 1995 Size Pipe	
Sump Pump <u>Yes No</u>	North
Downspout to Ground <u>Yes</u> No	
Septic Tank Pumped & Filled <u>Yes No</u> Contractor \walk   Exac	
Special Conditions	Drawing
Existing Home	2
New Construction	0 2 1
	A DIMIKES

NOTARY FOR COOK OF STREET WAS COMME.

## 、STOEPPELWERTH

7965 East 106th Street, Fishers, IN 46038-2505 phone: 317.849.5935 fax: 317.849.5942

JOB ID CARG1B.54

CONTROL# 94292 DRH

230 LIMERICK LANE PENDLETON, IN 46064



1" = 30'LOT AREA: 7,820 Sq. Ft.

LOT COVERAGE=35.8% M.L.A.G.=872.5 M.F.F.=873.0

STORM SEWER

PROPOSED GRADE PER PLAN XX.X XX.XAB AS BUILT GRADE S.S.D. SUB-SURFACE DRAIN SANITARY SEWER 6" AS BUILT SANITARY LATERAL 6" PROPOSED SANITARY LATERAL ASI

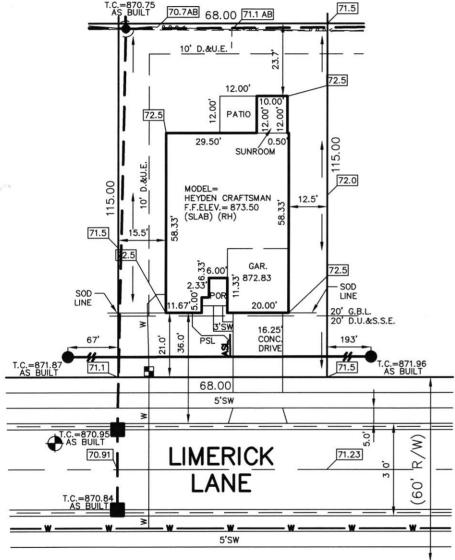
W 3/4" WATER CONNECTION WATER MAIN SWALE SANITARY MANHOLE

STORM MANHOLE CURB INLET

FIRE HYDRANT WATER METER

DRAINAGE, UTILITY & SANITARY SEWER EASEMENT DRAINAGE & UTILITY EASEMENT GARGE BUILDING LINE MINIMUM LOWEST ADJACENT D.&U.E. G.B.L. M.L.A.G. M.F.F.

GRADE MINIMUM FINISHED FLOOR



CONTRACTOR SHALL CUT 2.25' OFF OF LATERAL AND BEGIN FROM THAT POINT AND CONNECT TO HOUSE FOLLOWING PLOT PLAN.


LOT 54 CARRICK GLEN SECTION 1B

INST. #2020R012335 ZONING: SINGLE FAMILY 5' MINIMUM SIDE YARD 15' MINIMUM REAR YARD 50% MAXIMUM LOT COVERAGE

BENCHMARK TOP OF CASTING=870.95

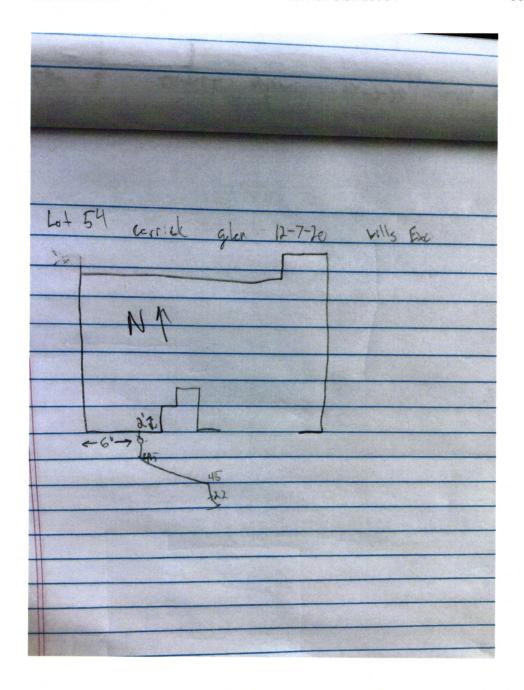
ALL UNDERGROUND SEWERS AND UTILITIES SHOWN ARE PLOTTED BY SCALE FROM "RECORD DRAWINGS" FURNISHED BY ENGINEER.

1,581 ± Sq. Ft. 3,795 ± Sq. Ft. SOD: SEEDING: CONC. DRIVEWAY: 593 ± Sq. Ft. PRIVATE WALK: 35 ± Sq. Ft. PUBLIC WALK: 259 ± Sq. Ft.



10/05/20 DTS









**Check Number** Date

1175160

09/30/20

DRH Inc. Controlled Disb

Stub 1 of 1

2720128

					6	2/20120
PO Numb Invoice Number	Subdv Lot# Lot	Address	Cost Cde Legal Desc	Gross	Deductions	Amount Paid
CG54SEW	55516 0054 230 Lime	rick Lane	5	760.00		760.00
				760.00		760.00

THIS CHECK IS PRINTED IN RED AND BLUE INK ON THE FACE ON CHEMICAL AND BLEACH REACTIVE PAPER WITH INVISIBLE FLUORESCENT FIBERS AND BASKETWEAVE ON BACK

DHHOMON' Builder

JP Morgan Chase Bank, N.A.

Check Number

1175160

**DRH Inc. Controlled Disb** 1341 Horton Circle Arlington, TX 76011

Syracuse, NY

50-937 213

2720128

Date Amount \$\*\*\*\*\*760.00 09/30/20

Void after 6 months from date of issue

SEVEN HUNDRED SIXTY AND 00/100 \*

Pay To The Order Of: FÁLL CREEK REGIONAL WASTE DISTRICT 9378 SOUTH 650 WEST PENDLETON IN 46064

lec # 011398